



Ward 9 & 10 Town Hall

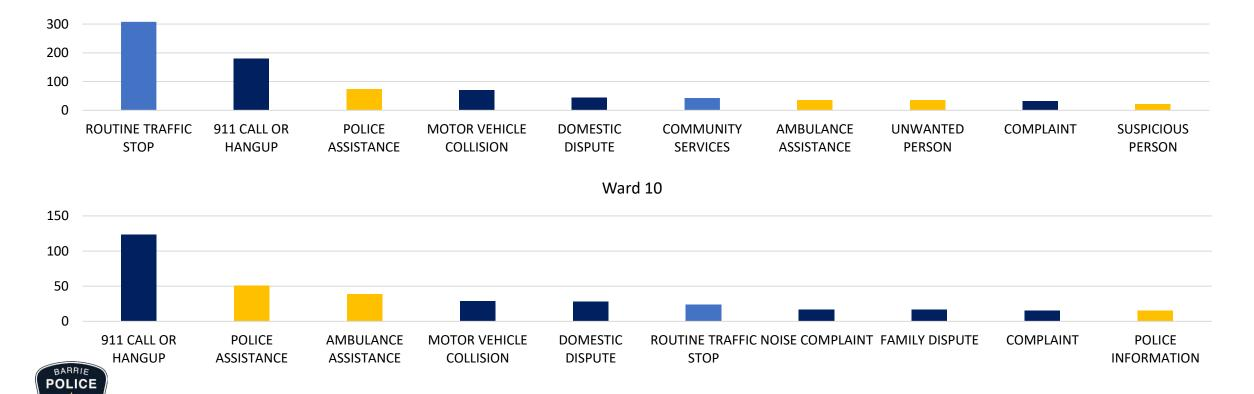
May 7th, 2024

Measurements of Police Activity



CAD Created Events – January to April 2024

Ward 9



Crime Count

Month: January - April

Ward 10	2020	2021	2022	2023	2024
Assault, Level 1	5	4	7	13	13
Fraud	3	6	4	7	17
Mischief	4	3	5	14	10
Theft under \$5000 from a Motor Vehicle	20	8	2	2	0
Bail Violations	4	5	4	7	6
Uttering threats	2	4	4	9	5
Theft under \$5000	8	1	4	3	8
Motor Vehicle Theft	1	0	7	7	7
Assault, level 2, weapon/bodily harm	2	1	1	6	3
Sexual Assault, Level 1	3	4	4	1	1



Crime Count

Month: January - April

Ward 9	2020	2021	2022	2023	2024
Theft Under \$5000 Shoplifting	15	11	28	14	73
Theft under \$5000	8	9	9	22	14
Fraud	8	8	17	13	10
Assault, Level 1	5	5	10	13	13
Mischief	10	5	5	10	10
Theft under \$5000 from a motor vehicle	9	11	4	2	2
Bail Violations	4	5	3	8	7
Motor Vehicle Theft	3	3	5	8	5
Breaking and entering	6	4	2	7	2
Uttering threats	8	2	2	2	6



Measurements of Police Activity



Offence

Assault, level 3, Aggravated

Assault, level 2, weapon/bodily harm

CDSA Methamphetamines (Crystal meth) - production

CDSA Methylenedioxyamphetamine (Ecstasy) - production

Shoplifting over \$5000

Shoplifting under \$5000





Police Initiatives – Harm Spot's

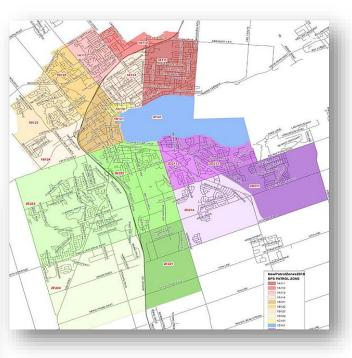
⊗ Harm Spots

7 Harm Spot Locations are currently patrolled throughout the city of Barrie, averaging 155 checks per month by front-line officers (approx. 50 hours)

Averaging a 60% decrease in crime harm within identified locations from the pre-measures of the initiative.







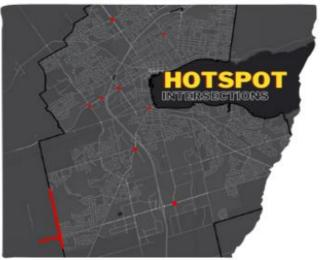




Police Initiatives – Traffic Hot Spot's



As part of our commitment to traffic safety, we are looking at what tactics police can use to reduce the number of MVCs occurring at identified high-volume hotspots. The Traffic Hotspot Project will explore different traffic calming and enforcement strategies as well as implement an educational campaign to reduce collisions.



- Bayview Dr & Mapleview Dr E
- · Townline Rd & Muirfield Dr
- · Essa Rd & Bryne Dr
- · Essa Rd & Tiffin St
- . Dunlop St W & Ferndale Dr N
- Dunlop St W & Cedar Pointe Dr
- Dunlop St W & Anne St N
- · Grove St E & St Vincent St
- · Bayfield St & Livingstone St W

NEXT STEPS

- Public Education: A public awareness campaign will be launched to inform the public of the project and affected intersections.
- Target, Test & Track: Each intersection will be targeted with a different traffic calming or enforcement strategy.
- Inform future deployment strategies: Results will be reviewed and presented so that the findings can help inform future deployment strategies and contribute to safer streets and pathways.



Citizens on Patrol










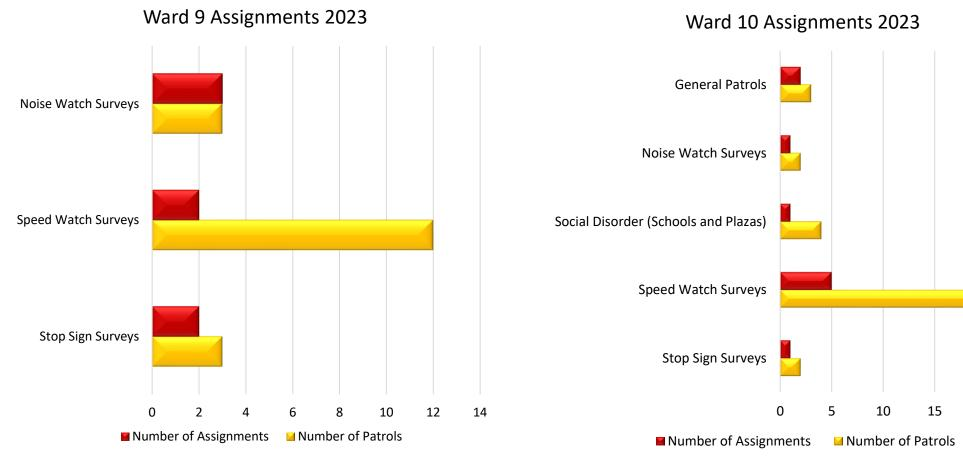








Police Initiatives – Citizens on Patrol

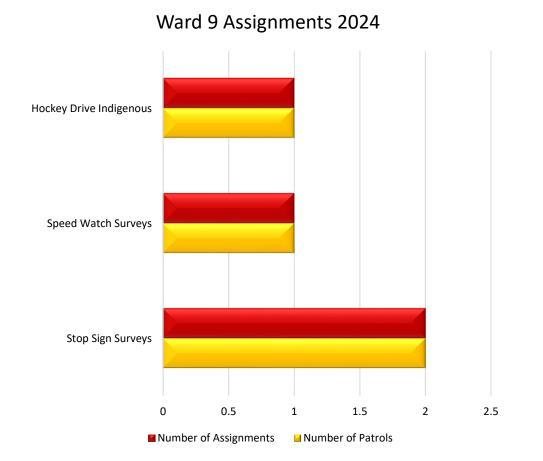


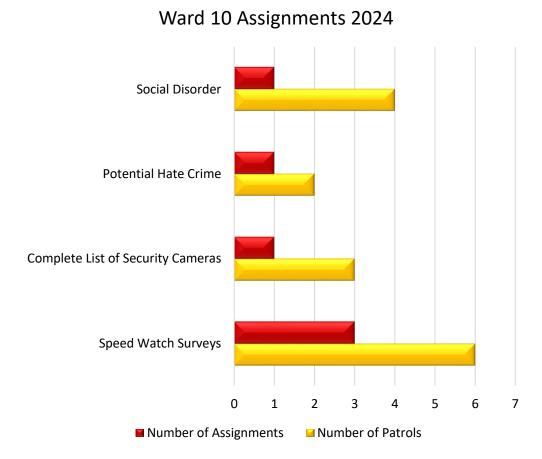


25

20

Police Initiatives - Citizens on Patrol







Questions?



BARRIE POLICE SERVICE

Evidence-Based Policing